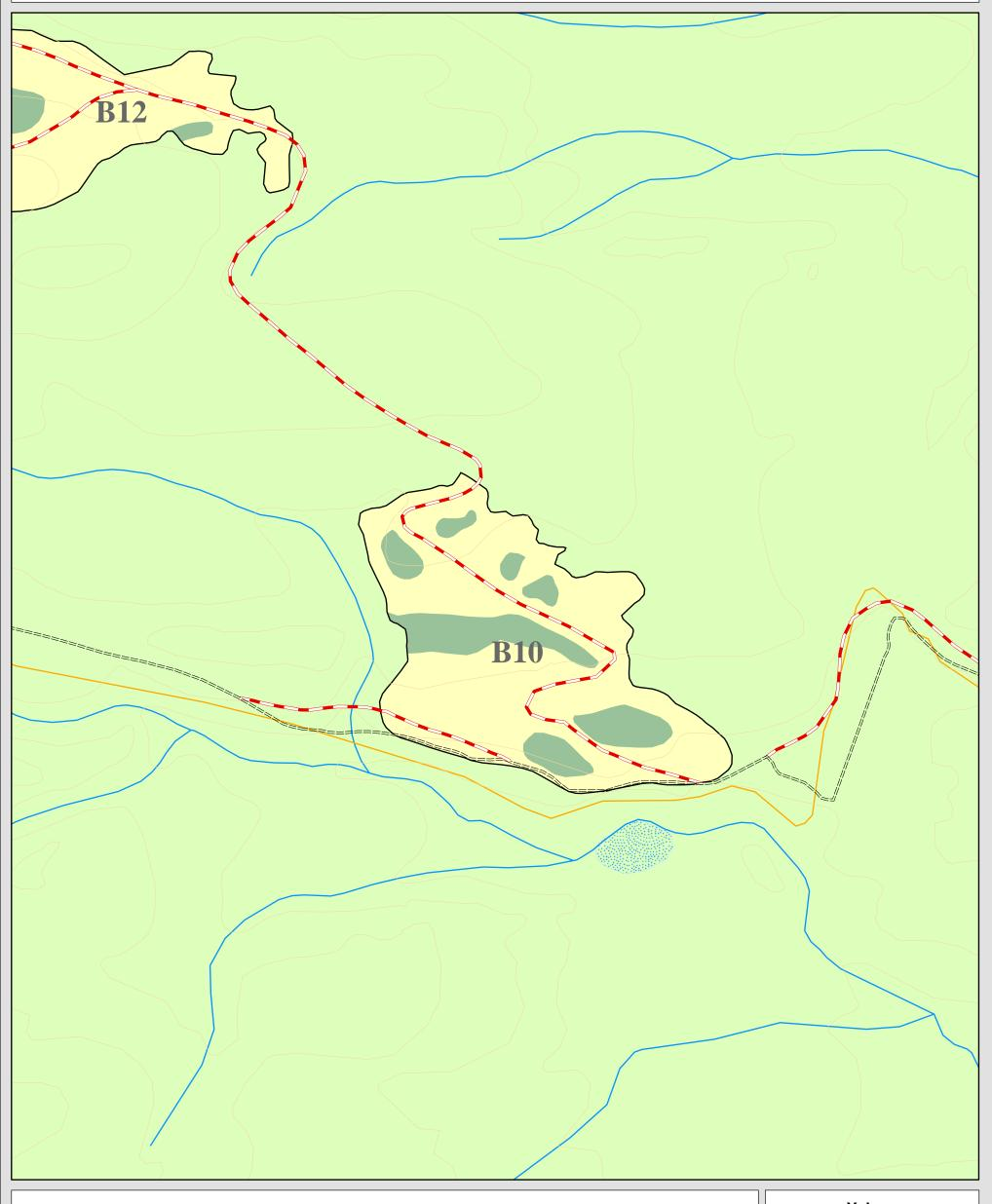
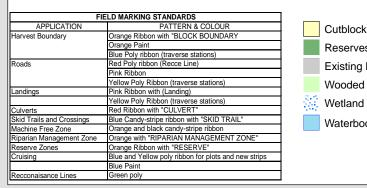

PROPOSED BLOCK MAP Block B10





| Cutblock Harvest Area | == | Built Logging Road |
|---------------------------|----|-----------------------|
| Reserves | | Proposed Logging Road |
| Existing Forest Openings. | _ | Alaska Highway |
| Wooded Area | | Trail |
| Wetland | | Cut line |
| Waterbody | | Contour |
| | _ | Stream |
| | | |





December 2004